
CHARDHAM YATRA 2019

The Divine Doors of Chardham will open for the pilgrims soon!









Yamunotri - 7th May, 2019 | Gangotri - 7th May, 2019 Kedarnath - 9th May, 2019 | Badrinath - 10th May, 2019 Government has no policy for directing pilgrims through a particular route. It is the choice of pilgrims and tour operators. However, Government of Uttarakhand strives to provide basic facilities across all routes

HELP-LINE NUMBERS















GMVN Chardham

Bangalore: 09886180515

Chennai: 09444109395

Haridwar: 09568006661

Hyderabad: 09493982645

Kolkata: 09831110999

Mumbai: 09869341919

Pune: 08483946957

Government is running helpline numbers to help the pilgrims and tourists who have any queries about Chardham Yatra 2019.

CHARDHAM YATRA PHOTOMETRIC REGISTRATION LOCATIONS 2019

- 1. Bus Stand Rishikesh
- 2. Gurudwara Rishikesh
- 3. Rahi Motel Haridwar
- 4. Railway Station Haridwar
- 5. Dobatta Uttarkashi
- 6. Hina Uttarkashi

- 7. Sonprayag
- 8. Phata
- 9. Gaurikund
- 10. Pandukeshwar
- 11. Govind Ghat

CHARDHAM YATRA 2019

ROUTES

THREE ROUTES TO COMPLETE CHARDHAM

- Haridwar-Rishikesh--- Most Popular
- Herbertpur-Barkot---For pilgrims coming from North-West of Uttarakhand (Most suitable for Yamunotri & Gangotri pilgrims)
- Kotdwar-Pauri-Srinagar The following presentation is about this route. Last year pilgrims took this route also.

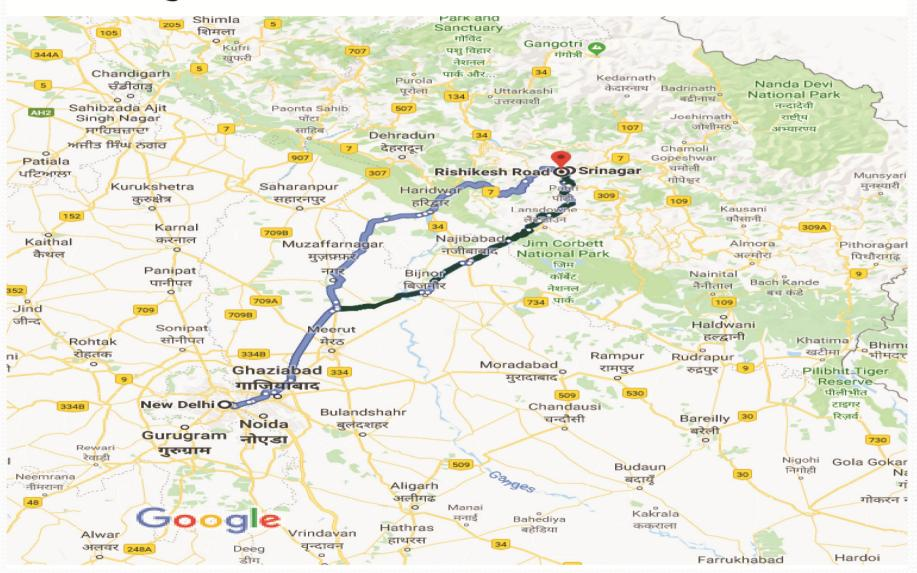
AN AMAZING ROUTE FOR CHARDHAM

HARIDWAR-RISHIKESH

AN AMAZING ALTERNATE ROUTE FOR CHARDHAM

PAURI

Srinagar via Rishikesh & via Pauri



DETAILS OF RISHIKESH ROUTE TO SRINAGAR GARHWAL

PLACES	DISTANCE	TIME
Delhi to Khatauli	113 km (via Upper Ganga canal and NH9)	2 hr 53 min
Khatauli to Rishikesh	127 km	2hr 51 min
Rishikesh to Srinagar	112 km	4 hr 14 min

TOTAL DISTANCE - 332 KM

TOTAL TIME- 8 HR 48 MIN

DETAILS OF ROUTE MAP VIA PAURI

PLACES	DISTANCE	TIME
ISBT, Delhi to Murad Nagar	34 km(Via GT Road)	ı hr 30 min
Muradnagar to Khatauli	64 km(UpperGanga canal)	ıhr 18min
Khatauli to Bijnor	47 km (Meeurt Pauri NH)	ı hr 6 min
Bijnor to Nazibabad	36 km (Via Kiratpur)	57 min
Nazibabad to Kotdwara	24 km (NH 534)	45 min
Kotdwara to Gumkhal	34 km (NH 534)	ıhr 12 min
Gumkhal to Pauri	72 km (NH 534)	2hr 8 min
Pauri to Srinagar	30 km	ı hr

TOTAL DISTANCE - 341 KM

TOTAL TIME – 9 HR

FACILITIES ON ROUTE TO SRINAGAR VIA PAURI

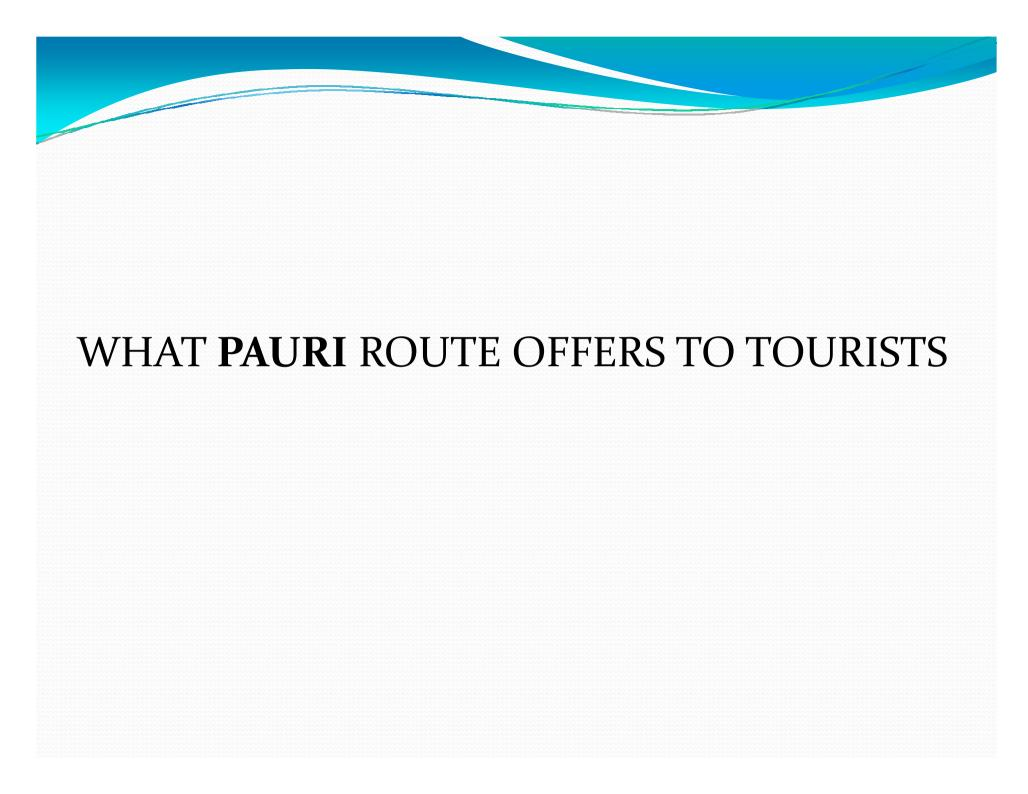
PLACE	HOTELS	ROOMS
Kotdwara	47	399
Duggada	10	50
Gumkhal	6	67
Satpuli	3	24
Pauri	26	400

TOTAL HOTELS- 95

TOTAL ROOMS-941

ROUTE COMPARISON

S. NO.	PAURI ROUTE	RISHIKESH ROUTE
1	Time Taken – 9 hr	Time Taken – 8 hr 48 min
2	Mountain Climate	River Valley Climate
3	Less Traffic	High Traffic Flow
4	Smooth Roads	Roads Under Construction




KANVASHRAM



CORBETT NATIONAL PARK




CANTONMENT TOWN LANSDOWNE



NAYAR JWALPA DEVI



PAURI STUNNING VIEWS



STAY CONNECTED



Facebook:

https://www.facebook.com/UttarakhandTou



rismOfficialPage/

Twitter: https://twitter.com/UTDBofficial



Instagram: https://www.instagram.com/utta

rakhand tourismofficial/?hl=en



Pinterest:

https://in.pinterest.com/utdbtourism/pins/



LinkedIn:

https://www.linkedin.com/company/1854 7976/admin/



Snapchat:

utdb_official



YouTube:

https://www.youtube.com/channel/UCX7c5

KGrPjG8tzna7xhro4g?view as=subscriber



Website:

www.uttarakhandtourism.gov.in

THANK YOU